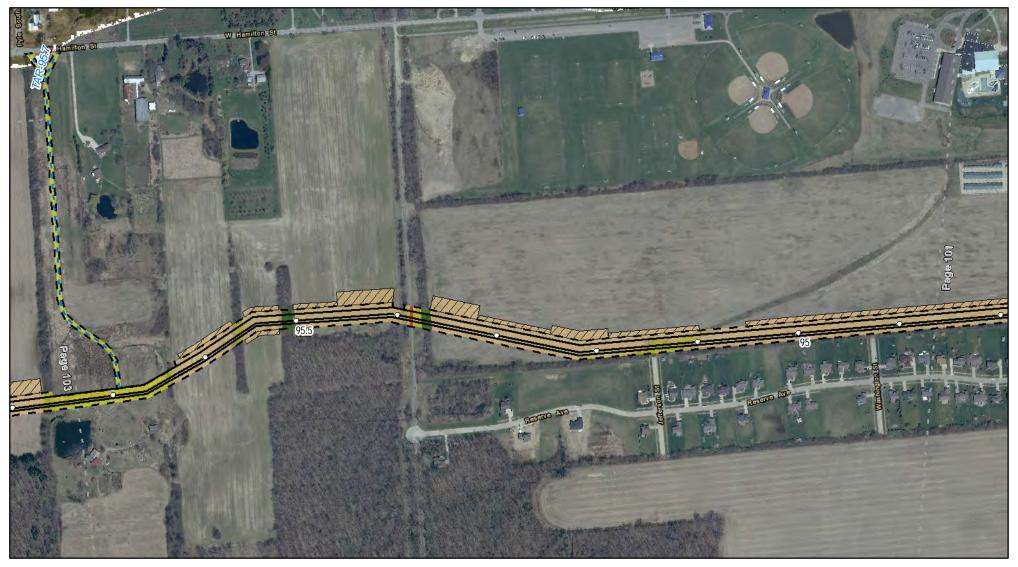


Land Uses Crossed by the NEXUS Project Pipeline Facilities


Lorain County, OH



Page 101 of 280







Land Uses Crossed by the NEXUS Project Pipeline Facilities

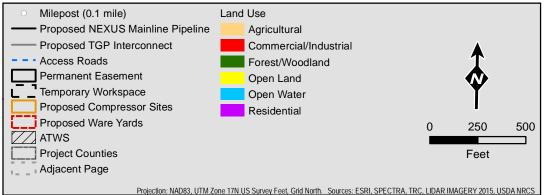
Lorain County, OH



Page 102 of 280







Land Uses Crossed by the NEXUS Project Pipeline Facilities


Lorain County, OH



Page 103 of 280







Land Uses Crossed by the NEXUS Project Pipeline Facilities

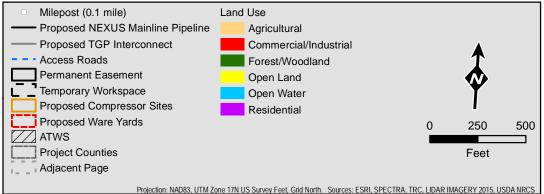
Lorain County, OH



Page 104 of 280







Land Uses Crossed by the NEXUS Project Pipeline Facilities


Lorain County, OH



Page 105 of 280







Projection: NAD83, UTM Zone 17N US Survey Feet, Grid North. Sources: ESRI, SPECTRA, TRC, LIDAR IMAGERY 2015, USDA NRCS

Appendix 8A

Land Uses Crossed by the NEXUS Project Pipeline Facilities


Lorain County, OH



Page 106 of 280







Land Uses Crossed by the NEXUS Project Pipeline Facilities

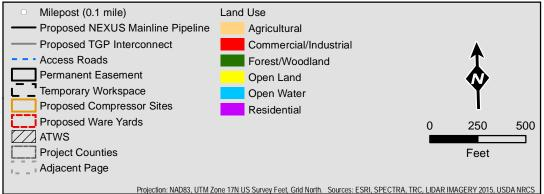
Lorain County, OH



Page 107 of 280







Land Uses Crossed by the NEXUS Project Pipeline Facilities


Lorain County, OH



Page 108 of 280







Land Uses Crossed by the NEXUS Project Pipeline Facilities

Huron County, OH



Page 109 of 280







Projection: NAD83, UTM Zone 17N US Survey Feet, Grid North. Sources: ESRI, SPECTRA, TRC, LIDAR IMAGERY 2015, USDA NRCS

Appendix 8A

Land Uses Crossed by the NEXUS Project Pipeline Facilities


Huron County, OH



Page 110 of 280








Land Uses Crossed by the NEXUS Project Pipeline Facilities

Huron County, OH



Page 111 of 280





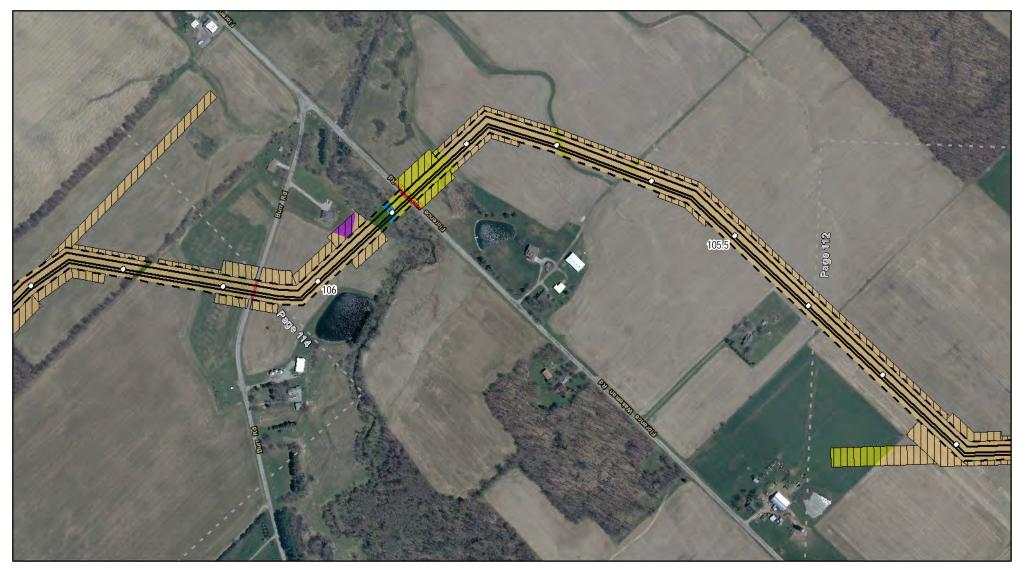
Land Uses Crossed by the NEXUS Project Pipeline Facilities

Erie County, OH




500

Page 112 of 280







Land Uses Crossed by the NEXUS Project Pipeline Facilities


Erie County, OH



Page 113 of 280







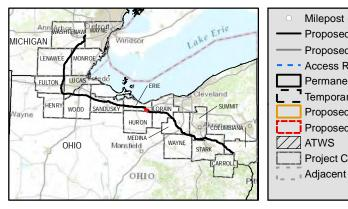
Land Uses Crossed by the NEXUS Project Pipeline Facilities


Erie County, OH



Page 114 of 280








Land Uses Crossed by the NEXUS Project Pipeline Facilities

Erie County, OH



Page 115 of 280






Land Uses Crossed by the NEXUS Project Pipeline Facilities

Erie County, OH



Page 116 of 280





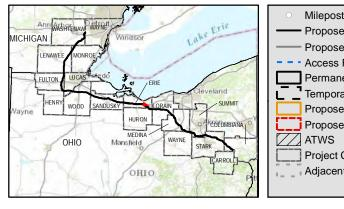
Land Uses Crossed by the NEXUS Project Pipeline Facilities


Erie County, OH



Page 117 of 280







Land Uses Crossed by the NEXUS Project Pipeline Facilities


Erie County, OH



Page 118 of 280





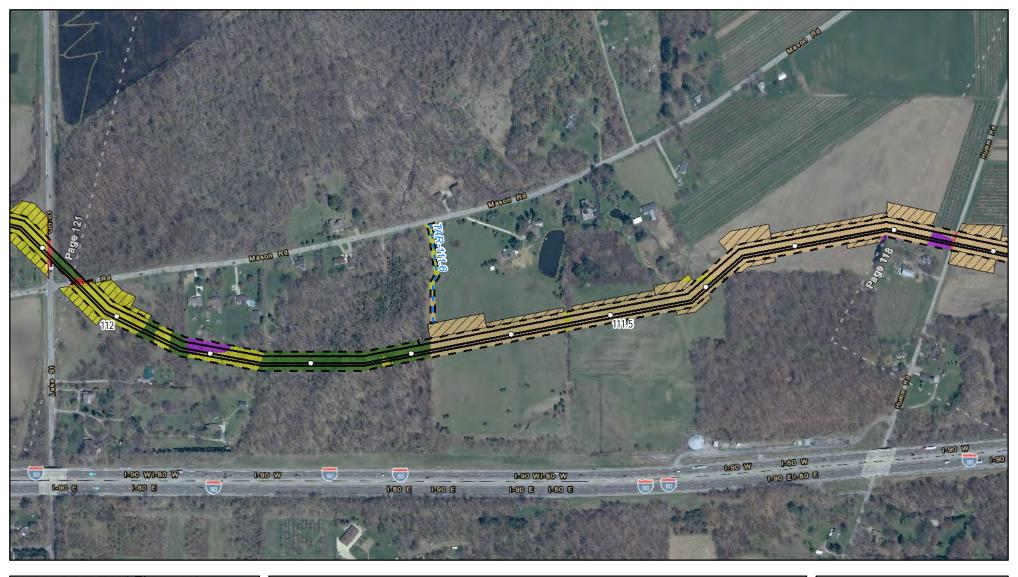


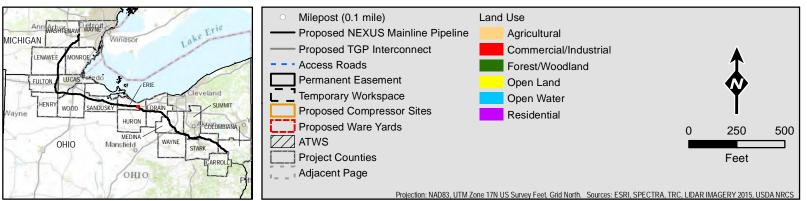
Land Uses Crossed by the NEXUS Project Pipeline Facilities

Erie County, OH



Page 119 of 280






Land Uses Crossed by the NEXUS Project Pipeline Facilities


Erie County, OH



Page 120 of 280







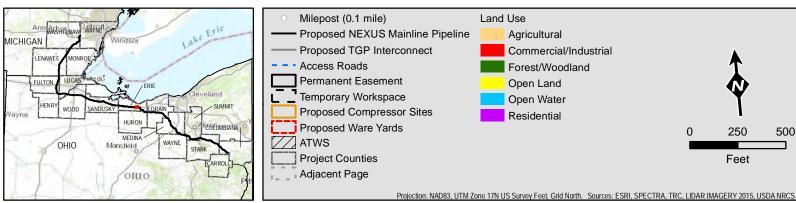
Land Uses Crossed by the NEXUS
Project Pipeline Facilities

Erie County, OH



Page 121 of 280





Land Uses Crossed by the NEXUS Project Pipeline Facilities

Erie County, OH

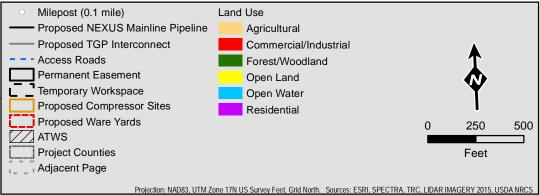


500

Page 122 of 280







Land Uses Crossed by the NEXUS Project Pipeline Facilities


Erie County, OH



Page 123 of 280







Land Uses Crossed by the NEXUS Project Pipeline Facilities


Erie County, OH



Page 124 of 280








Land Uses Crossed by the NEXUS Project Pipeline Facilities

Erie County, OH



Page 125 of 280





Land Uses Crossed by the NEXUS
Project Pipeline Facilities

Erie County, OH

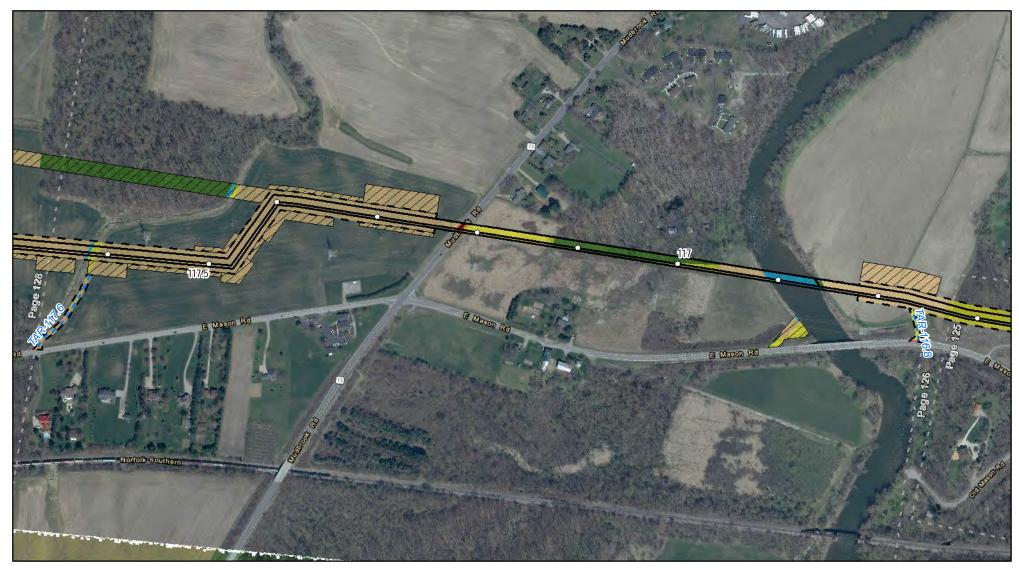


500


250

Feet

Page 126 of 280





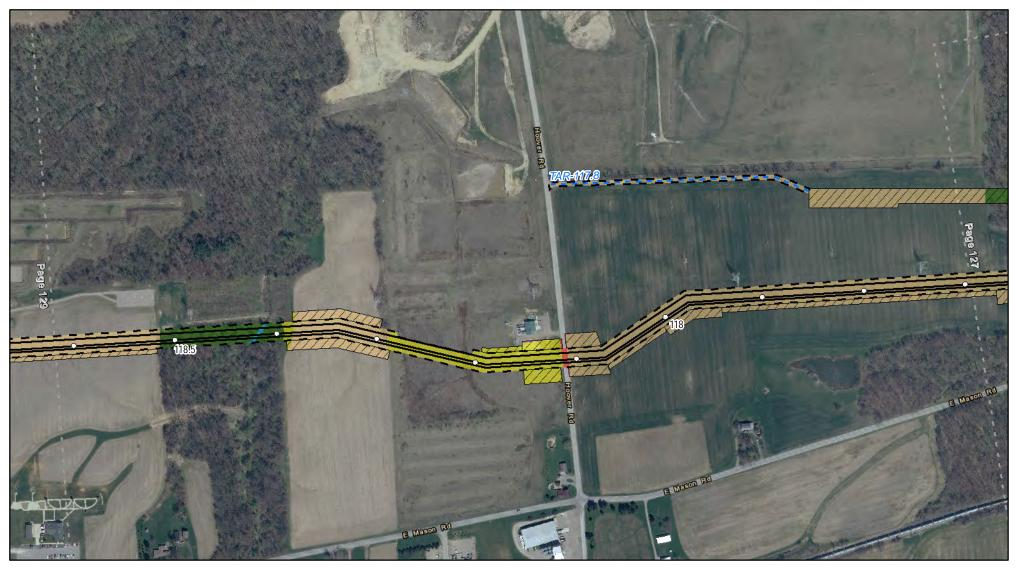


Land Uses Crossed by the NEXUS Project Pipeline Facilities

Erie County, OH



Page 127 of 280







Projection: NAD83, UTM Zone 17N US Survey Feet, Grid North. Sources: ESRI, SPECTRA, TRC, LIDAR IMAGERY 2015, USDA NRCS

Appendix 8A

Land Uses Crossed by the NEXUS Project Pipeline Facilities


Erie County, OH



Page 128 of 280







Land Uses Crossed by the NEXUS Project Pipeline Facilities


Erie County, OH



Page 129 of 280







Land Uses Crossed by the NEXUS Project Pipeline Facilities

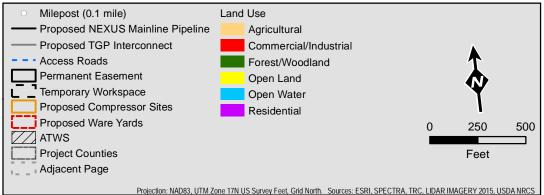
Erie County, OH



Page 130 of 280







Land Uses Crossed by the NEXUS Project Pipeline Facilities


Erie County, OH



Page 131 of 280







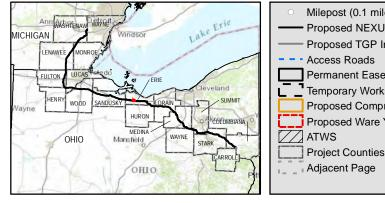
Land Uses Crossed by the NEXUS Project Pipeline Facilities


Erie County, OH



Page 132 of 280







Projection: NAD83, UTM Zone 17N US Survey Feet, Grid North. Sources: ESRI, SPECTRA, TRC, LIDAR IMAGERY 2015, USDA NRCS

Appendix 8A

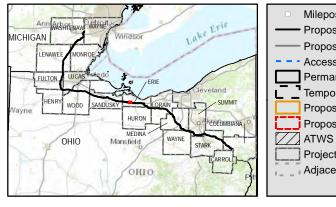
Land Uses Crossed by the NEXUS Project Pipeline Facilities


Erie County, OH



Page 133 of 280







Land Uses Crossed by the NEXUS Project Pipeline Facilities


Erie County, OH



Page 134 of 280







Land Uses Crossed by the NEXUS Project Pipeline Facilities

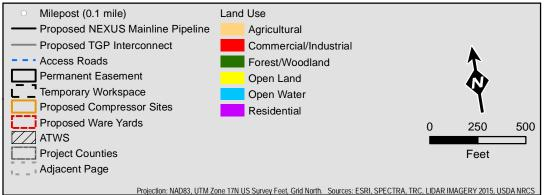
Erie County, OH



Page 135 of 280







Land Uses Crossed by the NEXUS Project Pipeline Facilities


Erie County, OH



Page 136 of 280







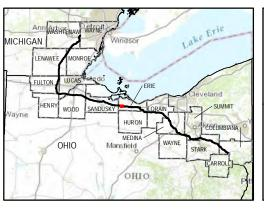
Land Uses Crossed by the NEXUS Project Pipeline Facilities

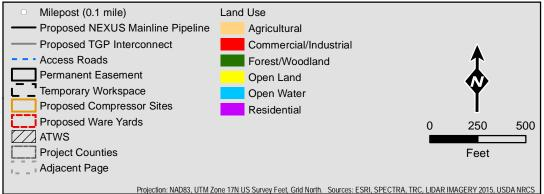
Erie County, OH



Page 137 of 280








Land Uses Crossed by the NEXUS Project Pipeline Facilities


Erie County, OH



Page 138 of 280







Projection: NAD83, UTM Zone 17N US Survey Feet, Grid North. Sources: ESRI, SPECTRA, TRC, LIDAR IMAGERY 2015, USDA NRCS

Appendix 8A

Land Uses Crossed by the NEXUS Project Pipeline Facilities


Erie County, OH



Page 139 of 280







Land Uses Crossed by the NEXUS Project Pipeline Facilities


Erie County, OH



Page 140 of 280







Projection: NAD83, UTM Zone 17N US Survey Feet, Grid North. Sources: ESRI, SPECTRA, TRC, LIDAR IMAGERY 2015, USDA NRCS


Appendix 8A

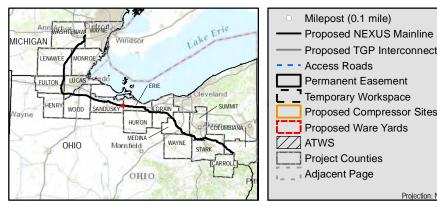
Land Uses Crossed by the NEXUS Project Pipeline Facilities


Erie County, OH



Page 141 of 280







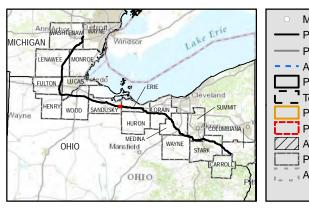
Land Uses Crossed by the NEXUS Project Pipeline Facilities


Sandusky County, OH



Page 142 of 280








Land Uses Crossed by the NEXUS Project Pipeline Facilities

Sandusky County, OH



Page 143 of 280





Land Uses Crossed by the NEXUS Project Pipeline Facilities

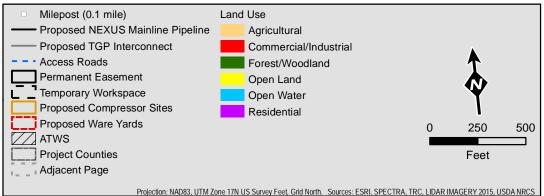
Sandusky County, OH



Page 144 of 280








Land Uses Crossed by the NEXUS Project Pipeline Facilities

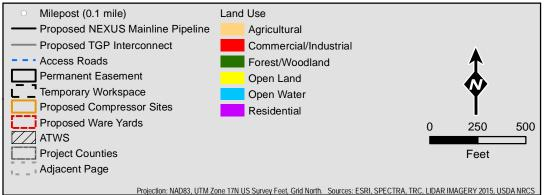
Sandusky County, OH



Page 145 of 280








Land Uses Crossed by the NEXUS Project Pipeline Facilities


Sandusky County, OH



Page 146 of 280








Land Uses Crossed by the NEXUS Project Pipeline Facilities

Sandusky County, OH



Page 147 of 280





500 250 Feet

Appendix 8A

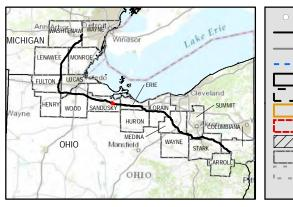
Land Uses Crossed by the NEXUS
Project Pipeline Facilities

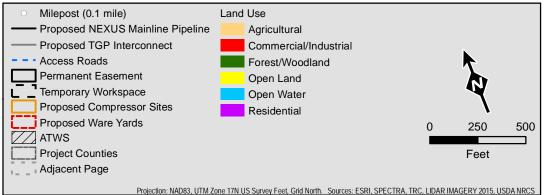
Sandusky County, OH



Page 148 of 280







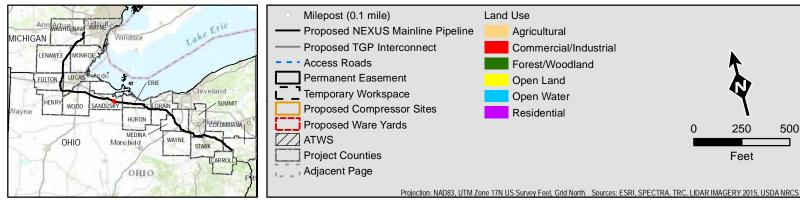
Land Uses Crossed by the NEXUS Project Pipeline Facilities

Sandusky County, OH



Page 149 of 280





Land Uses Crossed by the NEXUS
Project Pipeline Facilities

Sandusky County, OH



500

250

Feet

Page 150 of 280